Global Change Biology (2013) 19, 2940–2955, doi: 10.1111/gcb.12277

REVIEW

# The impacts of climate change and human activities on biogeochemical cycles on the Qinghai-Tibetan Plateau

HUAI CHEN\*†‡, QIUAN ZHU†‡, CHANGHUI PENG†§, NING WU\*±¶, YANFEN WANG±∥, XIUQING FANG§, YONGHENG GAO<sup>‡\*\*</sup>, DAN ZHU<sup>\*</sup><sup>‡</sup>, GANG YANG<sup>†</sup><sup>‡</sup>, JIANQING TIAN<sup>††</sup>, XIAOMING KANG ||, SHILONG PIAO<sup>†</sup><sup>§</sup>, HUA OUYANG<sup>¶</sup>, WENHUA XIANG ||||, ZHIBIN LUO<sup>†</sup>, HONG JIANG<sup>\*\*\*</sup>, XINGZHANG SONG<sup>\*\*\*</sup>, YAO ZHANG<sup>†</sup>, GUIRUI YU<sup>¶</sup>, XINQUAN ZHAO\*†††, PENG GONG‡‡‡, TANDONG YAO‡‡ and JIANGHUA WU§§§ \*Chengdu Institute of Biology, Chinese Academy of Sciences, Chengdu 610041, China, †Laboratory for Ecological Forecasting and Global Change, College of Forestry, Northwest Agriculture and Forest University, Yangling 712100, China, ‡Zoige Peatland and Global Change Research Station, Chinese Academy of Sciences, Hongyuan 624400, China, & Department of Biology Science, Institute of Environment Sciences, University of Quebec at Montreal, Montreal C3H 3P8, Canada, International Centre for Integrated Mountain Development, GPO Box 3226, Kathmandu, Nepal, ||Graduate University of Chinese Academy of Sciences, Beijing 100039, China, \*\*Institute of Mountain Hazards and Environment, Chinese Academy of Sciences, Chengdu 610041, China, *††Institute of Microbiology, Chinese Academy of Sciences, Beijing 100101, China, ‡‡Institute of Tibetan Plateau Research, Chinese* Academy of Sciences, Beijing 100085, China, §§College of Urban and Environmental Sciences, Peking University, Beijing 100871, China, ¶Institute of Geographic Science and Natural Resources Research, Chinese Academy of Sciences, Beijing 100101, China, |||Research Section of Forest Ecology, Central South University of Forestry and Technology, Changsha 410004, China, \*\*\*Zhejiang Provincial Key Laboratory of Carbon Cycling and Carbon Sequestration in Forest Ecosystems, Zhejiang Agriculture and Forestry University, Lin'an 311300, China, †††Northwest Institute of Plateau Biology, Chinese Academy of Sciences, Xining 810008, China, *‡‡‡*Centre for Earth System Science, Tsinghua University, Beijing 100084, China, *§§§Sustainable Resource Management,* Memorial University of Newfoundland, Corner Brook A2H 5G4, Canada

# Abstract

With a pace of about twice the observed rate of global warming, the temperature on the Qinghai-Tibetan Plateau (Earth's 'third pole') has increased by 0.2 °C per decade over the past 50 years, which results in significant permafrost thawing and glacier retreat. Our review suggested that warming enhanced net primary production and soil respiration, decreased methane (CH<sub>4</sub>) emissions from wetlands and increased CH<sub>4</sub> consumption of meadows, but might increase CH<sub>4</sub> emissions from lakes. Warming-induced permafrost thawing and glaciers melting would also result in substantial emission of old carbon dioxide  $(CO_2)$  and  $CH_4$ . Nitrous oxide  $(N_2O)$  emission was not stimulated by warming itself, but might be slightly enhanced by wetting. However, there are many uncertainties in such biogeochemical cycles under climate change. Human activities (e.g. grazing, land cover changes) further modified the biogeochemical cycles and amplified such uncertainties on the plateau. If the projected warming and wetting continues, the future biogeochemical cycles will be more complicated. So facing research in this field is an ongoing challenge of integrating field observations with process-based ecosystem models to predict the impacts of future climate change and human activities at various temporal and spatial scales. To reduce the uncertainties and to improve the precision of the predictions of the impacts of climate change and human activities on biogeochemical cycles, efforts should focus on conducting more field observation studies, integrating data within improved models, and developing new knowledge about coupling among carbon, nitrogen, and phosphorus biogeochemical cycles as well as about the role of microbes in these cycles.

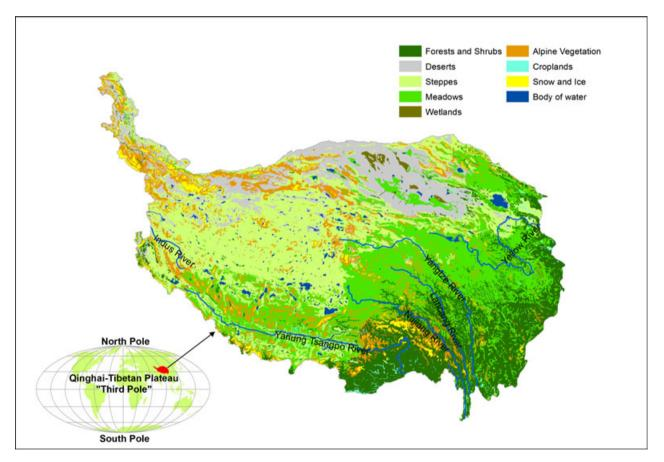
Keywords: carbon budget, ice retreat, intact ecosystems, land use change, permafrost

Received 23 December 2012 and accepted 12 May 2013

# Introduction

Correspondence: Changhui Peng, tel. +86 29 87080608, e-mail: peng.changhui@uqam.ca; Qiuan Zhu, fax +86 29 87081044, e-mail: qiuan.zhu@gmail.com; Huai Chen, tel. +86 28 82890538, fax +86 28 82890988, e-mails: chenhuai81@gmail.com In the last 50 years, human activities have caused unprecedented changes in many of the processes, and especially climate that control the structure and function of ecosystems and the services they provide. Such changes have been detrimental or even catastrophic in many parts of the world (Rockstrom et al., 2009), especially for the most sensitive and fragile ecosystems, including those in Arctic regions, Antarctic regions, and the Qinghai-Tibetan Plateau. However, despite being the 'third pole' of the Earth (average elevation 4000 m a.s.l.) and the world's largest plateau, with a size of about 2.5 million km<sup>2</sup> (almost a quarter of the area of China or the United States of America), the plateau receives much less attention than the Arctic and Antarctic regions (Qiu, 2008). Even so, the importance of this region has increasingly been acknowledged by scientists concerning themselves with climate-induced environmental changes. Furthermore, as is the case for the Arctic Region, the Qinghai-Tibetan Plateau with many of the natural ecological processes and feedbacks still intact, may provide one of the last remaining chances to study climate-induced environmental changes over a large region (Li & Zhou, 1998). Understanding these changes is important, because the plateau's high spatial heterogeneity has created a complex and diverse mosaic of vegetation communities that are likely to respond differently to climate change (Fig. 1).

Synthesis of relevant knowledge of this region is a crucial step for identifying the key environmental issues and exploring innovative approaches for sustaining ecosystem services and enhancing the ability of local communities to adapt to global change. Several recent articles have reviewed various aspects of the impacts of climate change on the Qinghai-Tibetan Plateau and have provided valuable information on these impacts (Cui & Graf, 2009; Harris, 2010; Yang *et al.*, 2010a). Although biogeochemical cycles are important ecological processes which are greatly influenced by climate change and human activities, especially for the fragile ecosystems, no one has yet comprehensively reviewed the impacts of climate



**Fig. 1** Distribution of vegetation types throughout the Qinghai-Tibetan Plateau, which is known as Earth's 'third pole'. The plateau's diverse climate conditions create an equally diverse vegetation pattern. Strong temperature and precipitation gradients along the steep mountains bordering the plateau to the south and east create a heterogeneous environment for vegetation, meanwhile make local vegetation communities highly sensitive to climate change. The wet and warm southeastern and eastern margins of the plateau are dominated by forests and shrubs. Above the treeline (more than ca. 4000 m a.s.l.), alpine meadow covers most of the area. The dry north-eastern and central parts of the plateau are characterized by temperate and alpine steppes. Alpine deserts form the main land-scape of the dry north-central and north-western parts of the plateau.

change and human activities on biogeochemical cycling on the plateau. In this article, we review studies of climate change, human activities and related environmental challenges, and synthesize the reported impacts on biogeochemical cycling on the plateau, including variations in plant biomass, the soil carbon stock, and fluxes of greenhouse gases, based on both field observations and modeling. We also discuss the effects of grazing and land cover change on the plateau's biogeochemistry. Finally, we highlight the limitations of the existing knowledge as well as future challenges and research directions.

# Climate change and climate-induced environmental issues on the Qinghai-Tibetan Plateau

# Ubiquitous and rapid warming

During the past five decades, the Qinghai-Tibetan Plateau has experienced a universal and significant warming (Yao et al., 1997; Liu & Chen, 2000; Duan et al., 2006; Li et al., 2010), except for some sporadic episodes of slight cooling (Fig. 2a and e). The temperature has increased by 0.2 °C per decade since 1960 (Fig. 2a), with the warming trend even intensified since 2000 (Yao et al., 2007). The rates of winter and autumn warming (more than 0.2 °C per decade) have been significantly faster than those of spring and summer warming (less than 0.2 °C per decade) (Xu et al., 2008; Li et al., 2010). Moreover, the northern part of the plateau has shown the most obvious warming (Li et al., 2010), with the rate as high as 0.08 °C yr<sup>-1</sup> (Fig. 2e). Furthermore, there has been a strong elevation effect (i.e. the warming is more prominent at higher elevations) on climatic warming throughout the plateau (Liu & Chen, 2000; Yao et al., 2000; Liu et al., 2009b), especially in winter. Temperatures reconstructed from  $\delta^{18}$ O records in ice cores and tree rings have, without exception, shown that the last century was the warmest period during at least the last millennium (Thompson et al., 1997; Yao et al., 1997; Shao et al., 2010), with temperatures reaching levels experienced during the mid-Holocene between 6000 and 8000 years ago (Thompson et al., 1989). Moreover, the Qinghai-Tibetan Plateau began warming earlier than other regions of China and even earlier than many other regions of the world at temporal scales ranging from thousands of years to decades (Thompson et al., 1997; Liu & Chen, 2000). Findings from ice cores have also suggested that large-amplitude climatic changes happened not only in the polar regions but also on the Qinghai-Tibetan Plateau, which has experienced much larger changes than those experienced by Greenland (Thompson et al., 1997; Yao et al., 1997, 2000). The recent warming rate of the Qinghai-Tibetan Plateau has been greater than those for the northern hemisphere, the southern hemisphere, and the world as a whole (Trenberth *et al.*, 2007). Hence, with its earlier and more intense warming, the Qinghai-Tibetan Plateau serves as a sensitive indicator of regional and global climate change (Li & Fang, 1999).

The future projections based on the IPCC global climate models clearly indicate that the warming trend on the plateau will continue, but uncertainties about its extent and pattern remain high (Trenberth *et al.*, 2007). Compared with the reference period from 1960 to 2010, under the two scenarios used in this article (A2 and B1, representing high and low greenhouse gas emission levels, respectively, See Appendix S1), the plateau's mean annual temperature is expected to increase by 2.6–5.2 °C by 2100 (Fig. 2c). Compared with the reference period from 1980 to 1999, the plateau's mean annual temperature is expected to increase by 1.5 to 2.9 °C between 2030 and 2049 and between 2080 and 2099, respectively, for the IPCC mid range emission (A1B) scenario (Liu *et al.*, 2009b).

# Slightly wetter climate

On the Qinghai-Tibetan Plateau, the precipitation falls mainly during the summer and autumn (from June to September), with winters and springs relatively drier. In contrast with the temperature trends, the precipitation trend since 1960 has shown less seasonal and spatial fluctuation but an overall slight increase and high interannual variation at the whole-plateau scale (Fig. 2b) (Xu et al., 2008; Kang et al., 2010; Li et al., 2010). The precipitation trends show a significant increase during the winter and spring, but nonsignificant decreases during the summer and autumn (Li et al., 2010). The central-eastern and southeastern regions generally showed increasing annual precipitation, with sporadic extremely wet periods, whereas other parts of the plateau generally showed decreasing precipitation (Fig. 2f) (Xu et al., 2008). Future projections of precipitation using the IPCC models indicate that the wetting trend will continue on the plateau (Fig. 2d). Compared with the reference period from 1960 to 2010, the two scenarios we examined in this study show increases of 38 or 272 mm in mean annual precipitation by 2100. However, such projections are highly uncertain (Piao et al., 2010).

# Glacier retreat

The Qinghai-Tibetan Plateau is the largest existing region of glaciers outside the northern and southern polar regions, with 36 973 glaciers covering a total area

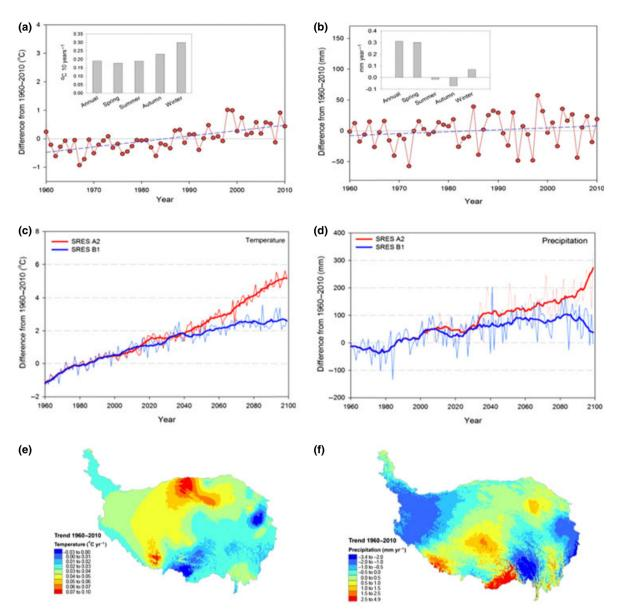


Fig. 2 Observed trends and future projections of climate on the Qinghai-Tibetan Plateau. (a) Observed mean annual temperature (derived from observed temperature data of meteorological stations of Meteorological Bureau of China) variations between 1960 and 2010 across the Qinghai-Tibetan Plateau, expressed as deviation from the mean during that period (red scatter line). The blue dashed line is a fit to the data: y = -37.838 + 0.019x (P < 0.001). The inset shows trends in seasonal temperature (°C per 10 years) during the period 1960–2010 with P values as: spring (P < 0.01), summer (P < 0.0001), autumn (P < 0.0001), and winter (P < 0.0001) (b) Observed mean annual precipitation (derived from observed temperature data of meteorological stations of Meteorological Bureau of China) variations between 1960 and 2010 across the Qinghai-Tibetan Plateau, expressed as deviation from the mean during that period (red scatter line). The blue dashed line is a fit to the data: y = -618.256 + 0.311x (P = 0.1936). The inset shows trends in seasonal precipitation (mm yr<sup>-1</sup>) during the period 1960–2100 with P values as: spring (P < 0.0001), summer (P = 0.9375), autumn (P = 0.4941), winter (P = 0.0044). (c) Annual temperature variations (thin lines) from 1960 to 2010 across the QTP under scenarios SRES A2 (red line) and SRES B1(blue line). The data were based on the Third Generation Coupled Global Climate Model (CGCM3.1) from Canadian Centre for Climate Modelling and Analysis (CCCma). The thick lines are 10 years running average. (d) Annual precipitation variations (thin lines) from 1960 to 2010 across the QTP under scenarios SRES A2 (red line) and SRES B1(blue line). (e) Spatial pattern of the temperature trends across the Qinghai-Tibetan Plateau from 1960 to 2010 (°C per year). Annual interpolated temperature layers were constructed using thin plate smoothing splines from 1960 to 2010. Linear fit is conducted for each grid cell and the slope is shown on the map. (f) Spatial pattern of the precipitation trends across the Qinghai-Tibetan Plateau from 1960 to 2010 (mm  $yr^{-1}$ ). Annual interpolated precipitation layers were constructed using thin plate smoothing splines from 1960 to 2010. Linear fit is conducted for each grid cell and the slope is shown on the map.

of 4.99 million ha, about 84% of the total area of glaciers in China (Liu et al., 2000). During the past 100 years, glaciers on the plateau have been continuously retreating (Pu et al., 2004), with the rate of retreat accelerating in the past decade (Yao et al., 2007; Takeuchi et al., 2009). There is some spatial variation in the glacial retreat: rates are relatively low in the interior of the plateau, intermediate at low-elevation margins, and greatest at higher elevations near these margins (Yao et al., 2007). A recent study showed that more than 80% of glaciers in western China have retreated, losing 4.5% of their combined areal coverage (Ding et al., 2006). In the short term, melting glaciers have increased runoff in some river systems, providing more water, but at the same time caused flooding and increased the risk of dangerous glacial outburst floods. Glacier retreat is attributed primarily to climatic warming, but the rapidity of the retreat is probably exacerbated by factors such as deposition of black soot (Xu et al., 2009). The glacial retreat has caused hydrological changes on the plateau, including increased river discharge and rising lake water levels (Kang et al., 2010). Recent glacier melting has increased river runoff by more than 5.5% (Yao et al., 2007), and water levels in most of the plateau's lakes have risen by up to 0.2 m yr<sup>-1</sup> (Zhang et al., 2011a), accompanied by expansion of many lakes (Liu et al., 2009a, 2010) on the plateau. Reduced emissions of black soot, in addition to reduced emission of greenhouse gases, may be required to avoid the demise of the Qinghai-Tibetan Plateau's glaciers and retain the benefits of these glaciers, and particularly their contribution to the water supplied to six of Asia's largest and most important rivers (the Indus, Yarlung Tsangpo, Nujiang, Lancang, Yangtze, and Yellow rivers; Fig. 1). Further efforts must be focused on continuous in situ monitoring of glacier fluctuations and their impacts on water availability for the ecosystems and populations on the plateau and in downstream regions.

# Permafrost thawing

The extensive permafrost (about 1.4 million km<sup>2</sup>) covers a significant portion of the Qinghai-Tibetan Plateau (Yang, 2004). However, the Tibetan permafrost is relatively warm and thin, mostly higher than -2.0 °C in temperature and <100 m in thickness (Cheng & Wu, 2007). As a result, it is highly sensitive to temperature changes, and significant warming, thawing, thinning, and retreat of permafrost have been reported throughout the plateau in recent decades (Yang *et al.*, 2010a). From the 1970s to the 1990s, the ground temperature of seasonally frozen soil and areas of some permafrost increased by 0.3–0.5 °C, whereas the mean annual ground temperature of areas of continuous permafrost

increased by 0.1–0.3 °C, with the top of the permafrost becoming 4 m deeper (Wang et al., 2000; Cheng & Wu, 2007). During the past decade, mean annual permafrost temperatures at a depth of 6.0 m have increased by 0.12–0.67 °C, with an average increase of about 0.43 °C (Wu & Zhang, 2008). The thickness of the active layer showed little or no change from 1956 to 1983, but increased sharply (by 39 cm) from 1983 to 2005 (Wu et al., 2010). Long-term temperature measurements have indicated that the lower altitudinal limit of the permafrost has moved upward by 25 m in the north of the study area during the last 30 years and upward by 50-80 m in the south of the study area during the last 20 years (Cheng & Wu, 2007). In addition, permafrost temperature gradients have changed dramatically along the Qinghai-Tibet Highway/Railway (Wu et al., 2010). Simulations predict that the Tibetan permafrost will continue to retreat and thaw, and that the area of permafrost may decrease by 8.8-19% by 2049 and by 13.4–58% by 2099 (Li & Cheng, 1999; Nan et al., 2005).

#### Human activities on the Qinghai-Tibetan Plateau

Although the plateau's environment is harsh and inhospitable, nomads might have entered the plateau from northern Asia between 25 000 and 30 000 years BP. (Aldenderfer & Yinong, 2004). Tens of thousands of years after this initial colonization, the plateau is now still regarded as a remote region with only 12 million people distributed throughout the plateau (Zhang *et al.*, 2005). However, since 1960, China's rapid economic growth has greatly increased the population of the plateau, now about threefold that of 1950 (Zhang *et al.*, 2005). As a result, the increased intensity of human activities has dramatically reshaped many parts of the plateau.

Changes in land cover and land use represent two of the most substantial human alterations of Earth's systems (Vitousek et al., 1997). Due to the extensive area of rangeland, which covers almost 60% of the plateau, livestock husbandry has become the major land use on the plateau. Since 1978, the livestock number has increased by almost 300% (Du, 2004). Moreover, significant changes have occurred as a result of the simultaneous increase in human and livestock populations: overgrazing, fertilization to improve forage production (Niu et al., 2009), rangeland privatization (Yan & Wu, 2005), and sedentarization of the formerly nomadic peoples (Lu et al., 2009). Such changes have increased human impacts on the plateau's environment. For example, heavy grazing is believed to lead to severe rangeland degradation or even desertification (Song et al., 2009). Since 1960, pervasive logging for commercial use has profoundly decreased the forest cover on

the Qinghai-Tibetan Plateau, especially in its eastern parts (Wu & Liu, 1998). The tripled population has accelerated the rate of urbanization, although the rate remains slower than in other regions of China (Fu, 2000). Since 1995, the combined influence of government and market mechanisms has led to rapid urbanization and economic growth. For example, the urban population of Tibet grew from 0.4 million in 1995 to 1.0 million in 2006 (Fan *et al.*, 2010). To mitigate the impacts of environmental degradation on the plateau, China has been implementing large-scale conservation programs, including the Natural Forest Conservation Program (initiated in 1998) and the Grain for Green Program (initiated in 1999) (Liu *et al.*, 2008).

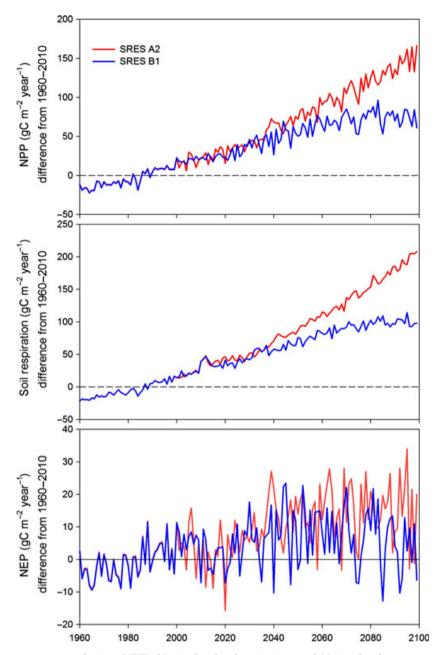
#### Impact of climate changes on biogeochemical cycles

#### Carbon and nitrogen cycling under climate change

Ecosystems of the Qinghai-Tibetan Plateau are very sensitive to climate change. The above-mentioned rapid and great warming have definitely shaped ecosystem structures and processes, with symptoms such as phenological changes (Yu et al., 2010; Chen et al., 2011b; Zhang et al., 2013) and a rapid decrease in plant abundance (Klein et al., 2004), which in turn have resulted in great shifts in carbon and nitrogen cycling (Zhang et al., 2012). Warming usually enhances both production and respiration. However, there are many uncertainties in which progress will dominate the other and whether the whole plateau is a carbon source or sink. Short-term experiments indicated that warming significantly increased biomass of forests (Zhao & Liu, 2009) and meadows (Li et al., 2011; Wang et al., 2012), decreased total aboveground net primary production (NPP) in the meadows(Klein et al., 2007), but showed no apparent effect on the photosynthetic rate and biomass accumulation of shrubs. The counterintuitive decrease in meadow NPP may partly be due to warming-enhanced top-down control via increased predation by predatory beetles on coprophagous beetles (decomposers), with cascading effects on nutrient cycling and primary productivity (Lin et al., 2011). Soil measurements conducted with open-top chambers (OTC) showed that warming significantly increased CO<sub>2</sub> effluxes in forest soils of the eastern Qinghai-Tibetan Plateau (Xu et al., 2010).Without changing soil moisture, Lin et al. (2011) introduced free-air temperature-enhancement (FATE) experiments to warm alpine meadows ecosystem, also finding that soil respiration increased by 9.2%. TEM, a process-based biogeochemistry model, indicated that the warming observed during the 20<sup>th</sup> century changed the Qinghai-Tibetan Plateau from a small carbon source or a carbon-neutral system during the early 20th century to a net carbon sink by the 1990s (36 Tg C yr<sup>-1</sup>), because plant carbon uptake (increased by 0.52 Tg C yr<sup>-1</sup>) was higher than soil carbon release (increased by 0.22 Tg C yr<sup>-1</sup>) (Zhuang *et al.*, 2010). Compared with the reference period from 1960 to 2010, if the projected warming continues under the two scenarios, both soil respiration and NPP in the future will increase greatly. However, different from the understanding of previous studies, according to our results, the soil carbon release will exceed plant carbon uptake by 2100 (Fig. 3).

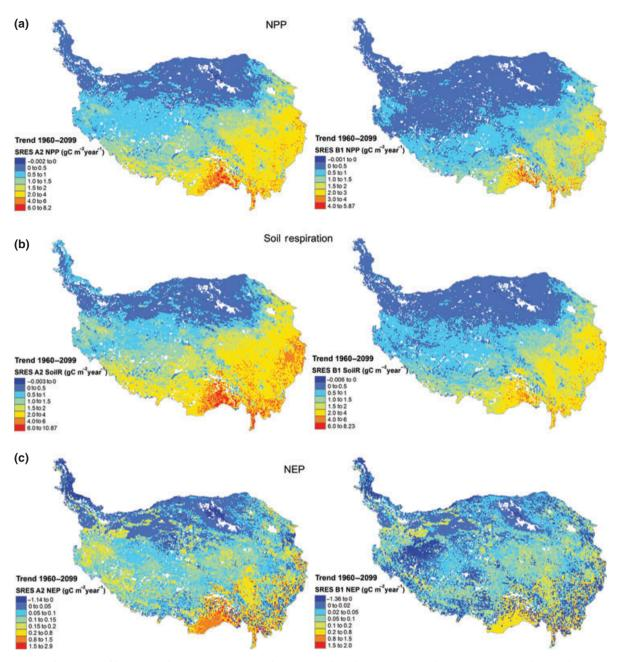
Although there are great uncertainties in changes of soil carbon stocks under climate warming, it is very likely that the soil carbon stock decreases if projected high-level warming continues on the plateau. An OTC warming experiment significantly decreased the labile fractions of the C and N soil pools (Xu et al., 2010); a FATE warming experiment also decreased litter mass by 19.3% during a 2-year decomposition period (Luo et al., 2010) and soil solution dissolved organic carbon (DOC) concentration by 14.1–17.2% (Luo et al., 2009). However, a 3-year FATE warming experiment increased labile C and N pools in alpine meadow soils as a result of increased litter inputs (Rui et al., 2011). Modeling using ORCHIDEE predicts a decrease in current soil organic carbon (SOC) stocks by ca. 10% and an increase in NPP by about 9% in grasslands of the plateau if the temperature increases by 2 °C (Tan et al., 2010). However, the SOC stock in the alpine grasslands remained relatively stable from the 1980s to 2004, probably because the increased rates of decomposition as the soil warmed during the sampling period may have been offset by increased soil C inputs due to increased grass productivity (Yang et al., 2009). Furthermore, a combination of warming and soil acidification on the plateau may potentially decrease the great soil inorganic carbon (SIC) stock (15.2 Pg C), which is as much as 2.1 times of SOC stocks (7.4 Pg C) (Yang et al., 2008, 2010b). However, the total amount of SOC and SIC is still not determined with limited observed data.

Although only a single study has simulated the effects of drying or wetting on ecosystem processes on the plateau (Wu *et al.*, 2008), many studies have shown that the spatial pattern of precipitation determines the spatial pattern of key components of the carbon and nutrient cycles (Piao *et al.*, 2006; Yang *et al.*, 2008, 2009; Tan *et al.*, 2010; Zhuang *et al.*, 2010; Wang *et al.*, 2013). The rain use efficiency of Tibetan grasslands was lower than global grasslands in general but displayed a similar trend with precipitation, which is critical for predicting potential responses of alpine ecosystems to changing precipitation regimes on the plateau (Yang *et al.*, 2010c; Wang *et al.*, 2013). In this study, the spatial patterns of changes in NPP and soil respiration were



**Fig. 3** (a) Simulated net primary production (NPP); (b) simulated soil respiration; and (c) simulated net ecosystem production (NEP) variations from 1960 to 2100 across the Qinghai-Tibetan Plateau, expressed as the deviation from the mean between 1960 and 2010. NPP, soil respiration, and NEP were simulated using a dynamic global vegetation model (the Integrated Biosphere Simulator, IBIS) under the SRES A2 and SRES B1 scenarios representing high and low greenhouse gas emission levels respectively (Appendix S1). The model was forced using climate data from the Third Generation Coupled Global Climate Model (CGCM3.1) developed by the Canadian Centre for Climate Modelling and Analysis. Here, soil respiration includes both root respiration and microbial respiration.

derived from simulated results using a dynamic global vegetation model (the Integrated Biosphere Simulator, IBIS) under the SRES A2 and SRES B1 scenarios (Fig. 4 and Appendix S1). The patterns of NPP and soil respiration were consistent to the predicted patterns of changes in precipitation on the plateau (Figs 2 and 4). Based on transect measurements, it was moisture, not temperature, that best explained the large-scale pattern of soil respiration (Geng *et al.*, 2012; Liu *et al.*, 2012). Furthermore, the extent of the effect of soil moisture was mainly determined by permafrost and pedogenesis (Baumann *et al.*, 2009). In both scenarios, the greatest increase in NPP and soil respiration occurred in the wetter southeastern parts of the plateau, with the



**Fig. 4** Spatial patterns of linear trends in net primary production (NPP); soil respiration; and net ecosystem production (NEP) on the Qinghai-Tibetan Plateau under the SRES A2 and SRES B1 scenarios (Appendix S1). Linear regression was conducted to fit the trends for each cell in the grid based on the annual simulated NPP, soil respiration, and NEP from 1960 to 2100; the results shown in the map represent the slopes of the regressions.

lowest increase (and a slight decrease in some areas) in the drier central and northern parts. These results suggested that wetting would accelerate biogeochemical cycles due to the increasing soil moisture, resulting in increased NPP and SOC, as was projected by Tan *et al.* (2010). Similar to the Arctic regions, with high-level warming accompanied by increased rain, the magnitude of the plateau carbon budget would depend upon changes in summer rain instead of temperatures (Sharp *et al.*, 2013).

The biogeochemical cycle for carbon is fundamentally coupled with the cycles for other elements and stoichiometrically influences both primary production and decomposition (Arneth *et al.*, 2010; Finzi *et al.*, 2011). For example, nitrogen availability plays a critical role in controlling NPP because nitrogen is the limited nutrient in many ecosystems. Nitrogen deposition experiments on the plateau have indicated that stimulated nitrogen deposition could enhance carbon sequestration, because the enhancement of NPP (Xu *et al.*, 2004; Zhao & Liu, 2008) would be greater than any enhancement of soil  $CO_2$  emission (Xu *et al.*, 2004), although the ratio of the two increases remains uncertain (Jiang *et al.*, 2010). However, the interaction between warming and nitrogen will not always have positive effects on plant growth (Zhao & Liu, 2008, 2009).

Permafrost is a large carbon reservoir, for example, the northern circumpolar permafrost region contains about 1 672 Pg organic carbon (Tarnocai *et al.*, 2009). The extensive permafrost on the Qinghai-Tibetan Plateau has, however, been subject to significant warming, leading to thawing of permafrost throughout the plateau in recent decades (Cheng & Wu, 2007; Lu *et al.*, 2008; Wu *et al.*, 2010; Yang *et al.*, 2010a). Such permafrost degradation caused rapid carbon loss through the efflux of CH<sub>4</sub> and CO<sub>2</sub>, and leaching of DOC (Walter *et al.*, 2006; Wang *et al.*, 2008; Wu *et al.*, 2013). From 1986 to 2000, the loss of SOC caused by permafrost degradation was estimated at 1.8 Tg C (Wang *et al.*, 2008).

# Greenhouse gases under climate change

Climate change on the Qinghai-Tibetan Plateau has greatly affected the plateau's biogeochemical cycles, as described earlier in this article, resulting in changes in the fluxes of greenhouse gases (primarily CO<sub>2</sub>, CH<sub>4</sub>, and N<sub>2</sub>O; related studies are summarized in Table 1). Although CO<sub>2</sub> fluxes from forests on the plateau are scarcely studied (Chen *et al.*, 2010), there have been

extensive researches about the diurnal, seasonal, and interannual variation in CO2 fluxes from steppes, meadows, and shrubs throughout the plateau in recent decades (Pei et al., 2003; Hirota et al., 2004; Zhao et al., 2005, 2006; Saito et al., 2009; Wang et al., 2009a). Alpine meadows and shrub meadows are considered to be CO<sub>2</sub> sinks (Hirota *et al.*, 2004; Zhao *et al.*, 2005), whereas steppes appear to be CO<sub>2</sub> emitters (Pei et al., 2003), and wetlands can be either a significant source (Zhao et al., 2005; Wang et al., 2009a) or a significant sink (Hao et al., 2011). Based on a 3-year eddy flux measurement study, temperature controlled the ecosystem CO<sub>2</sub> exchange of alpine meadows (Kato et al., 2006; Saito et al., 2009). Furthermore, warming also partly resulted in degradation of alpine meadows, thus enhancing CO<sub>2</sub> emission from such ecosystems (Wang et al., 2009a). Increasing nitrogen deposition has probably enhanced soil CO<sub>2</sub> emission from alpine meadows (Xu et al., 2004). With climate warming, substantial CO<sub>2</sub> would also be emitted from thawing permafrost and from peatlands on the Qinghai-Tibetan Plateau (Zhao et al., 2005; Wang et al., 2008; Hicks Pries et al., 2013). Warming-enhanced respiration (Dorrepaal et al., 2009) of subsurface peat may have transformed peatlands from net CO<sub>2</sub> consumers (sinks) into net CO<sub>2</sub> emitters (sources) on the plateau. Furthermore, exported old DOC from peatlands would contribute greatly to CO<sub>2</sub> emissions from nearby aquatic systems on the plateau (Singer et al., 2012).

On the Qinghai-Tibetan Plateau, the waterlogged and anoxic condition makes freshwater marshes (including undisturbed peatlands) and lakes net emitters of CH<sub>4</sub>, with high spatial and temporal variation in fluxes (Jin *et al.*, 1999; Hirota *et al.*, 2004; Chen *et al.*, 2008, 2009;

Table 1 Overview of greenhouse gas fluxes from different ecosystems on the Qinghai-Tibetan Plateau

Ecosystem	Location	$CO_2$ (mg m <sup>-2</sup> h <sup>-1</sup> )	CH <sub>4</sub> ( $\mu$ g m <sup>-2</sup> h <sup>-1</sup> )	$N_2O$ (µg m <sup>-2</sup> h <sup>-1</sup> )	Source
Forests	Miyaluo, Eastern Qinghai-Tibetan Plateau	15.8–2265.1	nd	nd	(Chen <i>et al.</i> , 2010)
Shrubs	Haibei research station	-1650.5 to 1224.4	nd	nd	(Zhao et al., 2005, 2006)
Meadows	Haibei research station Zoige	-2645.3 to 1302.1	-71.9 to 600	-2.05 to 110	(Kato <i>et al.,</i> 2004; Zhao <i>et al.,</i> 2005; Chen <i>et al.,</i> 2009, 2011a; Lin <i>et al.,</i> 2009; Jiang <i>et al.,</i> 2010)
Steppes	Damxung grassland station (91°05E, 30°25N)	-1314.7 to 380.2	-74.24 to -1.6	-0.50 to 0.76	(Pei et al., 2003; Shi et al., 2006a)
Farmland	Lhasa River valley	16.7-625	nd	nd	(Shi et al., 2006b)
Wetlands	Zoige; Huashixia Permafrost Station; Haibei research station	-550 to 595.8	-0.81 to 90	47.1 to 110	(Jin <i>et al.,</i> 1999; Hirota <i>et al.,</i> 2004; Chen <i>et al.,</i> 2008, 2009, 2011a)
Lakes	Zoige	$488.6\pm1036.2$	nd	nd	(Zhu et al., 2012)

nd, indicates no data.

Kato et al., 2011). There have been some preliminary studies of the methanogen community on the plateau (Zhang et al., 2008). Based on the distribution of wetlands, representative CH<sub>4</sub> fluxes, and the number of thaw days, a preliminary estimate of the emissions from Qinghai-Tibetan wetlands was 0.7-0.9 Tg CH<sub>4</sub> yr<sup>-1</sup> (Jin et al., 1999). However, researchers did not take into consideration the seasonal and interannual variations, which might arise great uncertainties in the plateau CH<sub>4</sub> budget (Jin et al., 1999; Kato et al., 2011; Chen et al., 2013). As climate warming has continued, the wetlands (excluding bodies of open water) of the Qinghai-Tibetan Plateau have grown drier or even vanished from 1967 to 2004 (Zhang et al., 2011b), which definitely decreased emission of CH<sub>4</sub>. Therefore, the CH<sub>4</sub> source strength of the Qinghai-Tibetan wetlands has weakened during the last 50 years, and would continue to weaken if the projected warming continues. Detailed information about the methanogens of the plateau and their relationships with the regional vegetation (Tian et al., 2012) would make it easier to understand the relative consequences of warming and drying.

On the other hand, the aerobic soils make steppes and meadows on the Qinghai-Tibetan Plateau a slight sink for CH<sub>4</sub> (Pei et al., 2003; Lin et al., 2009; Wang et al., 2009a; Kato et al., 2011; Wei et al., 2012). However, apparent CH<sub>4</sub> emission was observed in a typical meadow on the Qinghai-Tibetan Plateau (Cao et al., 2008; Wang et al., 2009b). Wang et al. believed that the apparent CH<sub>4</sub> emission should be attributed to differences in CH<sub>4</sub> uptake between vegetated and non-vegetated plots (Wang et al., 2009b), rather than differences in plant production of CH<sub>4</sub> under aerobic conditions (Houweling et al., 2006). On the plateau, however, no evidence has yet supported the hypothesis of plant-derived CH<sub>4</sub> emission (Kato et al., 2011). Therefore, for the whole plateau, we still regarded steppes and meadows as a CH<sub>4</sub> sink. Moreover, a recent study reported that warming-enhanced CH<sub>4</sub> oxidation during a FATE warming experiment (Zheng et al., 2012), which indicated that steppes and meadows could consume more CH<sub>4</sub> under the future warming. Although there are no data on CH<sub>4</sub> emission from lakes, Yang et al. (2011) suggested relatively high emission from lakes on the plateau due to its convergence of organic carbon in catchment, because lakes capture most of the DOC created within a catchment. Due to warming of the lake water (Yang et al., 2011) and general expansion of lakes on the plateau (Zhang et al., 2011a), CH<sub>4</sub> emission from these lakes may have increased, and the trend may have existed for some time, with especially high emission from enlarging littoral marshes surrounding lakes (Chen et al., 2009). Moreover, the expansion of thermokarst lakes would release substantial CH<sub>4</sub>

© 2013 John Wiley & Sons Ltd, Global Change Biology, 19, 2940–2955

through ebullition from labile Pleistocene-aged C if the permafrost region continues to warm (Walter *et al.*, 2006; Niu *et al.*, 2011).

Ruminants on the plateau are another important source of  $CH_4$  emission. Due to the smaller than-average size of yaks raised on the plateau, these yaks produce low  $CH_4$  emission (Ding *et al.*, 2010). However, with the tripling of yak and sheep populations since 1978 (Du, 2004), the  $CH_4$  source strength of these ruminants has inevitably increased.

N<sub>2</sub>O is expected to be the most potent terrestrial greenhouse gas on a time horizon of 20-500 years and is the chief precursor of tropospheric O<sub>3</sub>, which is also an important greenhouse gas (Arneth et al., 2010). On the plateau, steppes, meadows, and shrubs are currently acting as a weak source of N<sub>2</sub>O (Pei et al., 2003; Du et al., 2008; Kato et al., 2011; Zheng et al., 2012), whereas alpine wetlands may function either as a source (Chen et al., 2011a) or as a sink (Kato et al., 2011). Due to their great area, alpine meadows throughout the plateau are a relatively important source of N2O on the plateau, contributing an average annual emission of 0.3 Tg N<sub>2</sub>O (Du et al., 2008). However, large spatial and temporal variations exist in N<sub>2</sub>O emission, probably due to the complicated processes involved in the formation of N<sub>2</sub>O (Pei et al., 2003; Du et al., 2008; Jiang et al., 2010; Chen et al., 2011a; Kato et al., 2011). FATE warming experiments did not significantly affect N<sub>2</sub>O flux, probably due to the offsetting positive and negative effects of warming (Hu et al., 2010). However, a weak but significant positive correlation between N<sub>2</sub>O flux and the water-filled pore space suggested that precipitation is an important factor that controls N<sub>2</sub>O flux from alpine meadows (Jiang et al., 2010). Therefore, if the climate continues to grow wetter, as projected by the two scenarios in this study, the N<sub>2</sub>O emission from alpine meadows will be stimulated. Together with increasing nitrogen deposition, alpine meadows on the plateau would therefore emit slightly more N2O in the future (Jiang et al., 2010).

#### Consequences of human activities

#### Land cover and biogeochemistry

Although our focus in this article is on the interactions between climate and biogeochemical cycles, changes in the natural vegetation cover and in anthropogenic land use cannot be neglected because of their important effects on carbon cycling as well as the surface albedo, energy, and water balances (Chapin *et al.*, 2009). During the last 50 years, pervasive logging to produce commercial wood has profoundly decreased forest cover on the Qinghai-Tibetan Plateau, especially in its eastern parts (Wu & Liu, 1998). Deforestation or the replacement of forests by farmland could release substantial amounts of carbon into the atmosphere that would not be recaptured by terrestrial ecosystems (Arneth *et al.*, 2010). Afforestation and reforestation on the plateau should therefore be considered, particularly under national restoration programs such as the Natural Forest Conservation Program and the Grain for Green Program. The land cover change that results from both programs can significantly increase carbon sequestration (Liu *et al.*, 2008), especially in the eastern Himalayas and the Hengduan mountains, where forests are mainly distributed.

Grassland degradation and the shrinking area of wet meadow have been observed and are predicted to continue on the plateau (Cui et al., 2006; Xiang et al., 2009). Such processes are irreversible in the short term without large-scale human intervention, and would release a large amount of carbon, particularly if they are accompanied by permafrost thawing (Rigby et al., 2008). Extensive desertification on the plateau has significantly reduced soil organic carbon and nutrient contents in many areas, particularly in the north (Li et al., 2006). This reinforces the importance of monitoring human land uses to reduce the degradation of these vegetation communities. As mentioned above, the expansion of lakes (Zhang et al., 2011a) and their littoral wetlands on the plateau would not only increase methane emission but would also lead to biogeochemical alterations as a result of the flows of water and nutrients from terrestrial to aquatic ecosystems. This suggests the need for careful fertilizer management to avoid problems such as eutrophication of water body. Fertilization to support the expansion of forage-producing meadows after settling down of the former nomadic pastoralists has altered biomass allocation in alpine meadows (Niu et al., 2008), thereby affecting carbon and nitrogen cycles in ways that have increased emissions of  $NO_x$  (Jiang *et al.*, 2010). There have been few studies of the impacts of warming climate or of human induced land cover changes on biogeochemical cycles on the plateau, so it is difficult to provide a reliable quantitative synthesis. Integrating in situ experiments with modeling should therefore be a future research priority (Arneth et al., 2010).

#### Biogeochemical cycling under livestock grazing

Heterogeneous rangeland ecosystems, which cover about 60% of the plateau, encompass more territory than any other ecosystem on the plateau. In these ecosystems, nomadic Tibetan pastoralists have grazed their livestock for thousands of years. Thus, livestock grazing may have been the most important anthropogenic impact on the plateau's landscapes and biogeochemical cycles. In the past three decades, this impact has undergone significant changes such as overgrazing due to rising populations of both humans and livestock, pasture improvement (including ploughing and fertilization) (Niu et al., 2009), privatization of livestock ownership and rangelands (Yan & Wu, 2005), and sedentarization of pastoral nomads (Liu et al., 2009a), all of which have had profound impacts on rangeland ecosystems (Wu, 1999; Wu & Yan, 2002). Heavy grazing, for instance, is believed to cause severe rangeland degradation or even desertification on the Qinghai-Tibetan Plateau (Song et al., 2009; Wang et al., 2012), although this has been questioned by others (Klein et al., 2007; Harris, 2010), possibly due to a different definition of grazing intensity. Higher grazing intensity has been found to greatly increase soil respiration (Cao, 2004), but was believed by other researchers to potentially increase C and N pools in the soil-plant system of an alpine meadow (Gao et al., 2007, 2008; Hafner et al., 2012). However, a recent study suggested that grazing would increase carbon loss into the atmosphere if it decreased litter biomass and increased dung production during a period of continued warming (Luo et al., 2010).

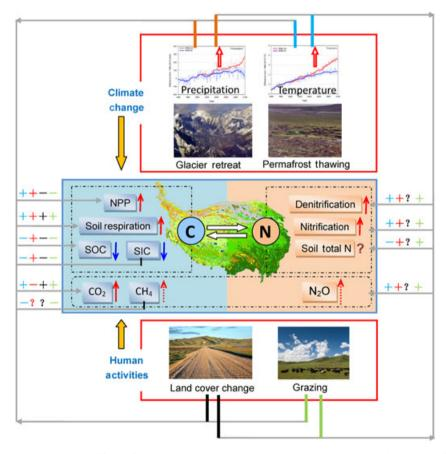
Although experimental warming was shown to increase species loss, the soil solution DOC concentration and aboveground net primary production (ANPP), grazing mitigated these effects on the plateau (Klein et al., 2004; Wang et al., 2012). Another study suggested that grazing might modify the effects of warming on soil C and N pools through its strong impacts on soil microbial processes and on N cycling (Rui et al., 2011). However, grazing is also believed to stimulate CO<sub>2</sub>, CH<sub>4</sub>, and N<sub>2</sub>O fluxes from alpine meadows and wetlands on the plateau (Lin et al., 2009). A recent study indicated that the stimulatory effect on N cycling and even on N<sub>2</sub>O emission might be more than offset by the effects of a parallel reduction in microbial biomass and inorganic nitrogen production in a steppe in Inner Mongolia (Wolf *et al.*, 2010). This result has implications for the steppes on the Qinghai-Tibetan Plateau, as this vegetation community is expanding due to shrinkage of the plateau's meadows (Chen et al., 2011b). However, warming was found to reduce the response of N<sub>2</sub>O fluxes to grazing on the plateau (Hu et al., 2010).

#### Comparisons with polar regions

Similar to the Qinghai-Tibetan Plateau, polar regions show significant warming and moistening trends (Raper *et al.*, 1983; Min *et al.*, 2008) and such trends may be amplified by ice-albedo feedback (Min *et al.*, 2008). Due to warming, arctic tundra ecosystems have recently changed from a net carbon sink to a source (Oechel et al., 1993; McKane et al., 1997); polar ice sheets are significantly losing their mass (Rignot & Thomas, 2002), causing changes not only in hydrological processes but also in elements' biogeochemical cycles in aquatic systems (Min et al., 2008; Singer et al., 2012). For Arctic regions, substantial old methane emits from Siberian thawing lakes as a positive feedback to climate warming (Zimov et al., 1997; Walter et al., 2006, 2007). Besides, thawing permafrost also increases old soil respiration in tundra ecosystems, with such increases in old soil respiration likely outpacing productivity in the future (Hicks Pries et al., 2013). However, when warming is combined with increased summer rain, the future Arctic regional carbon budget may depend on changes in summer rainfall, but not on temperature (Sharp et al., 2013). Compared with the Qinghai-Tibetan Plateau, biogeochemical cycles in the polar regions are probably less influenced by human activities and more impacted by ice and ocean processes, despite the already noticed effect of Antarctic tourism on carbon emissions (Farreny *et al.*, 2011).

#### Summary and outlook

Our review suggests that recent climate change has had significant impacts on biogeochemical cycling throughout the Qinghai-Tibetan Plateau, and that human activities such as grazing and changes in land cover have modified and sometimes amplified these impacts. Figure 5 summarizes the results of these changes to the best of our current knowledge. For the carbon cycle, the warmer and wetter climate has increased NPP and soil respiration (Tan *et al.*, 2010; Zhuang *et al.*, 2010), but the plateau has become an increasingly weak carbon sink, with significant decreases in both SOC and SIC due to increased  $CO_2$  emission (Wang *et al.*, 2008). If the plant species on the plateau can be confirmed to produce



**Fig. 5** Schematic diagram showing the effects of climate change, its induced cryospheric changes, and their cumulative impacts on the biogeochemical cycles of the Qinghai-Tibetan Plateau since 1960, and predictions for the near future. The warming and wetting is stimulating carbon and nitrogen cycling, and these trends are expected to continue for some time. As a result of the current and predicted future climate changes, the plateau will be a growing source of carbon and possibly a weakening emitter of methane and nitrous oxide. Human activities such as grazing and changes in land cover have modified these impacts of climate change, and will continue to do so. NPP, net primary production; SOC, soil organic carbon; SIC, soil inorganic carbon.

CH<sub>4</sub>, increased NPP will mean that the vegetation becomes a stronger source of CH<sub>4</sub>. Although the extent of typical peatlands has obviously decreased at most study sites (Zhang et al., 2011b), the glacier retreat and permafrost thawing that have been observed on the plateau could create larger or new freshwater marshes or lakes (Zhang et al., 2011a), which may lead to increased CH<sub>4</sub> emission from wetlands (Yang et al., 2011) and probably even large-scale ebullition of labile CH<sub>4</sub> originating during the Pleistocene (Walter et al., 2006). With the increase in human and livestock populations grazing has been ever greater, thus increased and intensified changes in land cover, further enhancing carbon loss from the plateau. One exception is moderate grazing, which may enhance carbon sequestration and increase the soil carbon stock (Hafner et al., 2012). However, the increasing livestock population will definitely increase ruminant emission of CH<sub>4</sub>.

In terms of the nitrogen cycle, the warmer and wetter climate has stimulated both nitrification and denitrification throughout the plateau, which would possibly increase N<sub>2</sub>O emission, although it is not clear whether the net effects will be increased or decreased soil N pools (Xu *et al.*, 2010; Rui *et al.*, 2011). Grazing might also modify the effect of warming on soil N pools through its strong impacts on N cycling (Rui *et al.*, 2011). Fertilization and grazing are also believed to stimulate N<sub>2</sub>O emission from the alpine meadows and wetlands on the plateau (Lin *et al.*, 2009; Jiang *et al.*, 2010). However, grazing might reduce N<sub>2</sub>O emission from the steppes (Wolf *et al.*, 2010).

If the projected warming and wetting continue, NPP and soil respiration will increase continually and the whole plateau will become an increasing source of carbon (Fig. 3). Warming-induced retreat of glaciers and permafrost thawing will stimulate substantial carbon loss through increased efflux of  $CH_4$  and  $CO_2$  and increased loss of DOC. With increasing nitrogen deposition, the projected wetting and warming trends will accelerate the nitrogen cycle and increase  $N_2O$  emission from the plateau, although our current understanding of the carbon and nitrogen biogeochemical cycles on the plateau is largely uncertain at different temporal and spatial scales.

Since 1960, humans have modified the impacts of climate change on the Qinghai-Tibetan Plateau, but as this review shows, researchers have generally overlooked the impacts of human activities on the Qinghai-Tibetan Plateau. Because the plateau has sensitive and fragile ecosystems highly vulnerable to climate change, especially in terms of the plateau's biogeochemical cycles, it is crucial that we improve our understanding of this unique part of the Earth. Although difficult to determine, the critical climate thresholds for the plateau's ecosystem structure and functions should be an urgent research priority (Piao *et al.*, 2010). To improve our understanding of the plateau's biogeochemistry, we must also study phosphorus dynamics, because this important nutrient can greatly affect carbon and nitrogen cycles through its effects on vegetation growth (Vitousek *et al.*, 2010). Climate change and human activities have already created an imbalance between carbon, nitrogen, and phosphorus cycles in Earth's life support system, but the consequences of these interactions remain poorly understood (Zhang *et al.*, 2008; Vitousek *et al.*, 2010; Peñuelas *et al.*, 2012).

Preliminary evidence suggests that microorganisms and their responses to climate change have contributed greatly to biogeochemical cycles, more than what we expected. Therefore, studies on soil microbes and their roles in biogeochemical cycles must become a future research priority. Moreover, large uncertainties remain in our estimates of greenhouse gas emissions from the Qinghai-Tibetan Plateau in response to climate change and human activities, mainly because of the inadequate spatial and temporal resolution of climatic, ecosystem, and anthropogenic parameters and a lack of high-resolution datasets capable of adequately describing the heterogeneous landscape and vegetation communities of the plateau. As a result, global climate models and dynamic global vegetation models cannot accurately estimate future climate and land cover changes on the plateau.

Based on this summary, future research should focus on the following(i) collecting more field data at various temporal and spatial scales by establishing a coordinated national and international research network; (ii) developing an improved process-based ecosystem model that can account for the complexity of biogeochemical cycles of C, N, and P on the plateau; and (iii) developing a new framework that combines high-resolution data with improved models so as to calibrate and validate biogeochemical models and improve our ability to predict the impacts of changing climate and human activities on biogeochemical cycling on the plateau.

# Acknowledgements

This study was supported by 100 Talents Program of The Chinese Academy of Sciences, by Program for New Century Excellent Talents in University (NCET-12-0477), by the National Natural Science Foundation of China (No. 31100348), by a Natural Sciences and Engineering Research Council of Canada (NSERC) discovery grant and by China's QianRen program. The authors give special thanks to Ms. Wan Xiong for her editing and valuable comments on the manuscript. They thank the subject editor and three anonymous reviewers for their detailed evaluation and constructive suggestions on their manuscript.

# BIOGEOCHEMICAL CYCLES ON TIBETAN PLATEAU 2953

#### References

- Aldenderfer M, Yinong Z (2004) The prehistory of the Tibetan Plateau to the seventh century A.D.: perspectives and research from China and the West since 1950. *Journal of World Prehistory*, 18, 1–55.
- Arneth A, Harrison SP, Zaehle S et al. (2010) Terrestrial biogeochemical feedbacks in the climate system. Nature Geoscience, 3, 525–532.
- Baumann F, He JS, Schmidt K, Kuhn P, Scholten T (2009) Pedogenesis, permafrost, and soil moisture as controlling factors for soil nitrogen and carbon contents across the Tibetan Plateau. *Global Change Biology*, **15**, 3001–3017.
- Cao G (2004) Grazing intensity alters soil respiration in an alpine meadow on the Tibetan Plateau. Soil Biology and Biochemistry, **36**, 237–243.
- Cao G, Xu X, Long R, Wang Q, Wang C, Du Y, Zhao X (2008) Methane emissions by alpine plant communities in the Qinghai-Tibet Plateau. Biology Letters, 4, 681–684.
- Chapin FS, Mcfarland J, David Mcguire A, Euskirchen ES, Ruess RW, Kielland K (2009) The changing global carbon cycle: linking plant-soil carbon dynamics to global consequences. *Journal of Ecology*, **97**, 840–850.
- Chen H, Yao SP, Wu N et al. (2008) Determinants influencing seasonal variations of methane emissions from alpine wetlands in Zoige Plateau and their implications. *Journal of Geophysical Research-Atmospheres*, **113**, D12303.
- Chen H, Wu N, Yao SP et al. (2009) High methane emissions from a littoral zone on the Qinghai-Tibetan Plateau. Atmospheric Environment, 43, 4995–5000.
- Chen B, Liu S, Ge J, Chu J (2010) Annual and seasonal variations of Q<sub>10</sub> soil respiration in the sub-alpine forests of the Eastern Qinghai-Tibet Plateau, China. Soil Biology and Biochemistry, 42, 1735–1742.
- Chen H, Wang M, Wu N, Wang Y, Zhu D, Gao Y, Peng C (2011a) Nitrous oxide fluxes from the littoral zone of a lake on the Qinghai-Tibetan Plateau. *Environmental Monitoring and Assessment*, 182, 545–553.
- Chen H, Zhu Q, Wu N, Wang Y, Peng C (2011b) Delayed spring phenology on the Tibetan Plateau may also be attributable to other factors than winter and spring warming. *Proceedings of the National Academy of Sciences*, **108**, E93.
- Chen H, Wu N, Wang YF et al. (2013) Inter-annual variations of methane emission from an Open Fen on the Qinghai-Tibetan Plateau: a three-year study. PLoS ONE, 8, e53878.
- Cheng G, Wu T(2007) Responses of permafrost to climate change and their environmental significance, Qinghai-Tibet Plateau. Journal of Geophysical Research, 112, F02503.
- Cui X, Graf H (2009) Recent land cover changes on the Tibetan Plateau: a review. *Climatic Change*, **94**, 47–61.
- Cui X, Graf H, Langmann B, Chen W, Huang R (2006) Climate impacts of anthropogenic land use changes on the Tibetan Plateau. *Global and Planetary Change*, 54, 33–56.
- Ding Y, Liu S, Li J, Shangguan D (2006) The retreat of glaciers in response to recent climate warming in western China. Annals of Glaciology, 43, 97–105.
- Ding XZ, Long RJ, Kreuzer M, Mi JD, Yang B (2010) Methane emissions from yak (Bos grunniens) steers grazing or kept indoors and fed diets with varying forage: concentrate ratio during the cold season on the Qinghai-Tibetan Plateau. *Animal Feed Science and Technology*, **162**, 91–98.
- Dorrepaal E, Toet S, Van Logtestijn RSP, Swart E, Van De Weg MJ, Callaghan TV, Aerts R (2009) Carbon respiration from subsurface peat accelerated by climate warming in the subarctic. *Nature*, 460, 616–619.
- Du M (2004) Mutual influence between human activities and climate change in the Tibetan Plateau during recent years. *Global and Planetary Change*, **41**, 241–249.
- Du Y, Cui Y, Xu X, Liang D, Long R, Cao G (2008) Nitrous oxide emissions from two alpine meadows in the Qinghai–Tibetan Plateau. Plant and Soil, 311, 245–254.
- Duan A, Wu G, Zhang Q, Liu Y (2006) New proofs of the recent climate warming over the Tibetan Plateau as a result of the increasing greenhouse gases emissions. *Chinese Science Bulletin*, 51, 1396–1400.
- Fan J, Wang H, Chen D, Zhang W, Wang C (2010) Discussion on sustainable urbanization in Tibet. *Chinese Geographical Science*, 20, 258–268.
- Farreny R, Oliver-Sola J, Lamers M et al. (2011) Carbon dioxide emissions of Antarctic tourism. Antarctic Science, 23, 556–566.
- Finzi AC, Austin AT, Cleland EE, Frey SD, Houlton BZ, Wallenstein MD (2011) Responses and feedbacks of coupled biogeochemical cycles to climate change: examples from terrestrial ecosystems. *Frontiers in Ecology and the Environment*, 9, 61–67.
- Fu X (2000) An analysis of urbanization and its dynamical mechanism in Qinghai-Tibet Plateau. *Journal of Natural Resources*, **15**, 369–374.
- Gao YH, Luo P, Wu N, Chen H, Wang GX (2007) Grazing Intensity Impacts on Carbon Sequestration in an Alpine Meadow on the Eastern Tibetan Plateau. *Research Journal of Agriculture and Biological Sciences*, 3, 642–647.

- Gao YH, Luo P, Wu N, Chen H, Wang GX (2008) Grazing intensity impacts on N pools and cycling in an alpine meadow on the eastern Tibetan Plateau. Applied Ecology and Environmental Research, 6, 69–79.
- Geng Y, Wang Y, Yang K et al. (2012) Soil respiration in Tibetan alpine grasslands: belowground biomass and soil moisture, but not soil temperature, best explain the large-scale patterns. PLoS ONE, 7, e34968.
- Hafner S, Unteregelsbacher S, Seeber E et al. (2012) Effect of grazing on carbon stocks and assimilate partitioning in a Tibetan montane pasture revealed by 13 CO<sub>2</sub> pulse labeling. Global Change Biology, 18, 528–538.
- Hao YBHYB, Cui XY, Wang YF et al. (2011) Predominance of precipitation and temperature controls on ecosystem CO<sub>2</sub> exchange in Zoige alpine wetlands of Southwest China. Wetlands, 31, 413–422.
- Harris RB (2010) Rangeland degradation on the Qinghai-Tibetan Plateau: a review of the evidence of its magnitude and causes. *Journal of Arid Environments*, 74, 1–12.
- Hicks Pries CE, EaG Schuur, Crummer KG (2013) Thawing permafrost increases old soil and autotrophic respiration in tundra: partitioning ecosystem respiration using δ13C and Δ14C. Global Change Biology, 19, 649–661.
- Hirota M, Tang YH, Hu QW et al. (2004) Methane emissions from different vegetation zones in a Qinghai-Tibetan Plateau wetland. Soil Biology & Biochemistry, 36, 737–748.
- Houweling S, Röckmann T, Aben I et al. (2006) Atmospheric constraints on global emissions of methane from plants. *Geophysical Research Letters*, **33**, L15821.
- Hu Y, Chang X, Lin X et al. (2010) Effects of warming and grazing on N<sub>2</sub>O fluxes in an alpine meadow ecosystem on the Tibetan Plateau. Soil Biology and Biochemistry, 42, 944–952.
- Jiang C, Yu G, Fang H, Cao G, Li Y (2010) Short-term effect of increasing nitrogen deposition on CO<sub>2</sub>, CH<sub>4</sub> and N<sub>2</sub>O fluxes in an alpine meadow on the Qinghai-Tibetan Plateau, China. Atmospheric Environment, 44, 2920–2926.
- Jin H, Wu J, Cheng G, Nakano T, Sun G (1999) Methane emissions from wetlands on the Qinghai-Tibet Plateau. *Chinese Science Bulletin*, 44, 2282–2286.
- Kang S, Xu Y, You Q, Flügel W-A, Pepin N, Yao T (2010) Review of climate and cryospheric change in the Tibetan Plateau. *Environmental Research Letters*, 5, 015101.
- Kato T, Tang Y, Gu S et al. (2004) Carbon dioxide exchange between the atmosphere and an alpine meadow ecosystem on the Qinghai-Tibetan Plateau, China. Agricultural and Forest Meteorology, 124, 121–134.
- Kato T, Tang Y, Gu S, Hirota M, Du M, Li Y, Zhao X (2006) Temperature and biomass influences on interannual changes in CO<sub>2</sub> exchange in an alpine meadow on the Qinghai-Tibetan Plateau. *Global Change Biology*, **12**, 1285–1298.
- Kato T, Hirota M, Tang Y, Wada E (2011) Spatial variability of CH<sub>4</sub> and N<sub>2</sub>O fluxes in alpine ecosystems on the Qinghai–Tibetan Plateau. *Atmospheric Environment*, 45, 5632–5639.
- Klein JA, Harte J, Zhao XQ (2004) Experimental warming causes large and rapid species loss, dampened by simulated grazing, on the Tibetan Plateau. *Ecology Letters*, 7, 1170–1179.
- Klein J, Harte J, Zhao XQ (2007) Experimental warming, not grazing, decreases rangeland quality on the Tibetan Plateau. *Ecological Applications*, 17, 541–557.
- Li X, Cheng G (1999) A GIS-aided response model of high altitude permafrost to global change. *Science in China Series D: Earth Sciences*, **29**, 185–192.
- Li J, Fang X (1999) Uplift of the Tibetan Plateau and environmental changes. Chinese Science Bulletin, 44, 2117–2124.
- Li W, Zhou X (1998) Ecosystems of Qinghai-Xizang (Tibetan) Plateau and Approach for Their Sustainable Management. Guangdong Science & Technology Press, Guangzhou, in Chinese
- Li X, Jia X, Dong G (2006) Influence of desertification on vegetation pattern variations in the cold semi-arid grasslands of Qinghai-Tibet Plateau, North-west China. *Journal of Arid Environments*, **64**, 505–522.
- Li L, Yang S, Wang Z, Zhu X, Tang H (2010) Evidence of warming and wetting climate over the Qinghai-Tibet Plateau. Arctic, Antarctic, and Alpine Research, 42, 449–457.
- Li N, Wang GX, Gao YH, Wang JF (2011) Warming effects on plant growth, microbial biomass and soil enzymes activities of two alpine meadows in Tibetan Plateau. *Polish Journal of Ecology*, **59**, 25–35.
- Lin X, Wang S, Ma X et al. (2009) Fluxes of CO<sub>2</sub>, CH<sub>4</sub>, and N<sub>2</sub>O in an alpine meadow affected by yak excreta on the Qinghai-Tibetan Plateau during summer grazing periods. Soil Biology and Biochemistry, 41, 718–725.
- Lin X, Zhang Z, Wang S et al. (2011) Response of ecosystem respiration to warming and grazing during the growing seasons in the alpine meadow on the Tibetan Plateau. Agricultural and Forest Meteorology, 151, 792–802.
- Liu X, Chen B (2000) Climatic warming in the Tibetan Plateau during recent decades. International Journal of Climatology, 20, 1729–1742.

#### 2954 H. CHEN et al.

- Liu Z, Su Z, Yao T, Wang W, Shao W (2000) Resouces and distribution of glaciers on the Tibetan Plateau. *Resource Science*, 22, 49–52, in Chinese with an English abstract.
- Liu J, Li S, Ouyang Z, Tam C, Chen X (2008) Ecosystem services special feature: ecological and socioeconomic effects of China's policies for ecosystem services. *Proceedings of the National Academy of Sciences*, **105**, 9477–9482.
- Liu J, Wang S, Yu S, Yang D, Zhang L (2009a) Climate warming and growth of highelevation inland lakes on the Tibetan Plateau. *Global and Planetary Change*, 67, 209–217.
- Liu X, Cheng Z, Yan L, Yin Z-Y (2009b) Elevation dependency of recent and future minimum surface air temperature trends in the Tibetan Plateau and its surroundings. *Global and Planetary Change*, 68, 164–174.
- Liu J, Kang S, Gong T, Lu A (2010) Growth of a high-elevation large inland lake, associated with climate change and permafrost degradation in Tibet. *Hydrology and Earth System Sciences*, 14, 481–489.
- Liu WJ, Chen SY, Qin X et al. (2012) Storage, patterns, and control of soil organic carbon and nitrogen in the northeastern margin of the Qinghai-Tibetan Plateau. Environmental Research Letters, 7, 035401.
- Lu H, Wu N, Yang X et al. (2008) Spatial pattern of Abies and Picea surface pollen distribution along the elevation gradient in the Qinghai–Tibetan Plateau and Xinjiang, China. Boreas, 37, 254–262.
- Lu T, Wu N, Luo P (2009) Sedentarization of Tibetan nomads. *Conservation Biology*, 23, 1074.
- Luo C, Xu G, Wang Y et al. (2009) Effects of grazing and experimental warming on DOC concentrations in the soil solution on the Qinghai-Tibet Plateau. Soil Biology and Biochemistry, 41, 2493–2500.
- Luo C, Xu G, Chao Z et al. (2010) Effect of warming and grazing on litter mass loss and temperature sensitivity of litter and dung mass loss on the Tibetan Plateau. *Global Change Biology*, 16, 1606–1617.
- McKane RB, Rastetter EB, Shaver GR, Nadelhoffer KJ, Giblin AE, Laundre JA, Chapin FS (1997) Reconstruction and analysis of historical changes in carbon storage in arctic tundra. *Ecology*, 78, 1188–1198.
- Min S-K, Zhang X, Zwiers F (2008) Human-Induced Arctic Moistening. *Science*, **320**, 518–520.
- Nan Z, Li S, Cheng G (2005) Prediction of permafrost distribution on the Qinghai-Tibet Plateau in the next 50 and 100 years. *Science in China Series D: Earth Sciences*, 48, 797–804.
- Niu K, Luo Y, Choler P, Du G (2008) The role of biomass allocation strategy in diversity loss due to fertilization. *Basic and Applied Ecology*, **9**, 485–493.
- Niu K, Choler P, Zhao B, Du G (2009) The allometry of reproductive biomass in response to land use in Tibetan alpine grasslands. *Functional Ecology*, 23, 274–283.
- Niu FJ, Lin ZJ, Liu H, Lu JH (2011) Characteristics of thermokarst lakes and their influence on permafrost in Qinghai-Tibet Plateau. *Geomorphology*, 132, 222–233.
- Oechel WC, Hastings SJ, Vourlitis G, Jenkins M, Riechers G, Grulke N (1993) Recent change of Arctic tundra ecosytems from a net carbon dioxide sinke to a source. *Nature*, 361, 520–523.
- Pei Z, Ouyang H, Zhou C, Xu X (2003) Fluxes of CO<sub>2</sub>, CH<sub>4</sub>, N<sub>2</sub>O from alpine grassland in the Tibetan Plateau. Journal of Geographical Sciences, 13, 27–34.
- Peñuelas J, Sardans J, Rivas-Ubach A, Janssens IA (2012) The human-induced imbalance between C, N and P in Earth's life system. *Global Change Biology*, 18, 3–6.
- Piao S, Fang J, He J (2006) Variations in vegetation net primary production in the Qinghai-Xizang Plateau, China, from 1982 to 1999. *Climatic Change*, 74, 253–267.
- Piao S, Ciais P, Huang Y et al. (2010) The impacts of climate change on water resources and agriculture in China. Nature, 467, 43–51.
- Pu J, Yao T, Wang N, Su Z, Shen Y (2004) Fluctuations of the Glaciers on the Qinghai-Tibetan Plateau during the Past Century. *Journal of Glaciology and Geocryology*, 26, 517–522, in Chinese with an English abstract.
- Qiu J (2008) China: the third pole. Nature, 454, 393-396.
- Raper SCB, Wigley TML, Jones PD, Kelly PM, Mayes PR, Limbert DWS (1983) Recent temperature changes in the Arctic and Antarctic. *Nature*, 306, 458–459.
- Rigby M, Prinn RG, Fraser PJ et al. (2008) Renewed growth of atmospheric methane. Geophysical Research Letters, 35, L22805.
- Rignot E, Thomas RH (2002) Mass balance of polar ice sheets. Science, 297, 1502–1506.
  Rockstrom J, Steffen W, Noone K et al. (2009) A safe operating space for humanity. Nature. 461, 472–475.
- Rui YC, Wang SP, Xu ZH et al. (2011) Warming and grazing affect soil labile carbon and nitrogen pools differently in an alpine meadow of the Qinghai-Tibet Plateau in China. Journal of Soils and Sediments, 11, 903–914.
- Saito M, Kato T, Tang Y (2009) Temperature controls ecosystem CO<sub>2</sub>exchange of an alpine meadow on the northeastern Tibetan Plateau. *Global Change Biology*, 15, 221–228.

- Shao X, Xu Y, Yin ZY, Liang E, Zhu H, Wang S (2010) Climatic implications of a 3585-year tree-ring width chronology from the northeastern Qinghai-Tibetan Plateau. Quaternary Science Reviews, 29, 2111–2122.
- Sharp ED, Sullivan PF, Steltzer H, Csank AZ, Welker JM (2013) Complex carbon cycle responses to multi-level warming and supplemental summer rain in the high Arctic. Global Change Biology, 19, 1780–92.
- Shi P, Sun X, Xu L, Zhang X, He Y, Zhang D, Yu G (2006a) Net ecosystem CO<sub>2</sub> exchange and controlling factors in a steppe—Kobresia meadow on the Tibetan Plateau. Science in China Series D: Earth Sciences, 49, 207–218.
- Shi P, Zhang X, Zhong Z, Ouyang H (2006b) Diurnal and seasonal variability of soil CO<sub>2</sub> efflux in a cropland ecosystem on the Tibetan Plateau. Agricultural and Forest Meteorology, 137, 220–233.
- Singer GA, Fasching C, Wilhelm L, Niggemann J, Steier P, Dittmar T, Battin TJ (2012) Biogeochemically diverse organic matter in Alpine glaciers and its downstream fate. *Nature Geoscience*, 5, 710–714.
- Song X, Yang G, Yan C, Duan H, Liu G, Zhu Y (2009) Driving forces behind land use and cover change in the Qinghai-Tibetan Plateau: a case study of the source region of the Yellow River, Qinghai Province, China. *Environmental Earth Sciences*, 59, 793–801.
- Takeuchi N, Miyake T, Nakazawa F et al. (2009) A shallow ice core re-drilled on the Dunde Ice Cap, western China: recent changes in the Asian high mountains. Environmental Research Letters, 4, 045207.
- Tan K, Ciais P, Piao S et al. (2010) Application of the ORCHIDEE global vegetation model to evaluate biomass and soil carbon stocks of Qinghai-Tibetan grasslands. *Global Biogeochemical Cycles*, 24, GB1013.
- Tarnocai C, Canadell JG, EaG Schuur, Kuhry P, Mazhitova G, Zimov S (2009) Soil organic carbon pools in the northern circumpolar permafrost region. *Global Biogeochemical Cycles*, 23, GB2023.
- Thompson LG, Mosley-Thompson E, Davis ME et al. (1989) Holocene-Late Pleistocene climatic ice core records from Qinghai-Tibetan Plateau. Science, 246, 474-477.
- Thompson LG, Yao T, Davis ME et al. (1997) Tropical climate instability: the last glacial cycle from a Qinghai-Tibetan Ice Core. Science, 276, 1821–1825.
- Tian J, Chen H, Dong X, Wang Y (2012) Relationship between archaeal community structure and vegetation type in a fen on the Qinghai–Tibetan Plateau. *Biology and Fertility of Soils*, 48, 349–356.
- Trenberth KE, Jones PD, Ambenje P et al. (2007) Observations: Surface and Atmospheric Climate Change. In: Climate Change 2007: The Physical Science Basis. Contribution of Working Group I to the Fourth Assessment Report of the Intergovernmental Panel on Climate Change (eds Solomon S, Qin D, Manning M, Chen Z, Marquis M, Averyt KB, Tignor M, Miller HL), pp. 237–336. Cambridge, United Kingdom and New York, NY, USA.
- Vitousek PM, Mooney HA, Lubchenco J, Melillo JM (1997) Human Domination of Earth's Ecosystems. *Science*, **277**, 494–499.
- Vitousek PM, Porder S, Houlton BZ, Chadwick OA (2010) Terrestrial phosphorus limitation: mechanisms, implications, and nitrogen–phosphorus interactions. *Ecological Applications*, 20, 5–15.
- Walter KM, Zimov SA, Chanton JP, Verbyla D, Chapin FS (2006) Methane bubbling from Siberian thaw lakes as a positive feedback to climate warming. *Nature*, 443, 71–75.
- Walter KM, Edwards ME, Grosse G, Zimov SA, Chapin FS, Iii, (2007) Thermokarst lakes as a source of atmospheric CH4 during the last deglaciation. *Science*, **318**, 633–636.
- Wang SL, Jin HJ, Li SX, Zhao L (2000) Permafrost degradation on the Qinghai-Tibet Plateau and its environmental impacts. *Permafrost and Periglacial Processes*, 11, 43–53.
- Wang G, Li Y, Wang Y, Wu Q (2008) Effects of permafrost thawing on vegetation and soil carbon pool losses on the Qinghai–Tibet Plateau, China. *Geoderma*, 143, 143– 152.
- Wang J, Wang G, Hu H, Wu Q (2009a) The influence of degradation of the swamp and alpine meadows on CH4 and CO<sub>2</sub> fluxes on the Qinghai-Tibetan Plateau. *Environmental Earth Sciences*, 60, 537–548.
- Wang SP, Yang XX, Lin XW et al. (2009b) Methane emission by plant communities in an alpine meadow on the Qinghai-Tibetan Plateau: a new experimental study of alpine meadows and oat pasture. *Biology Letters*, 5, 535–538.
- Wang S, Duan J, Xu G et al. (2012) Effects of warming and grazing on soil N availability, species composition, and ANPP in an alpine meadow. Ecology, 93, 2365–2376.
- Wang SQ, Fan JW, Song MH et al. (2013) Patterns of SOC and soil C-13 and their relations to climatic factors and soil characteristics on the Qinghai-Tibetan Plateau. Plant and Soil, 363, 243–255.

- Wei D, Ri X, Wang Y, Wang Y, Liu Y, Yao T (2012) Responses of CO<sub>2</sub>, CH4 and N2O fluxes to livestock exclosure in an alpine steppe on the Tibetan Plateau, China. *Plant and Soil*, **359**, 45–55.
- Wolf B, Zheng X, Brüggemann N et al. (2010) Grazing-induced reduction of natural nitrous oxide release from continental steppe. Nature, 464, 881–884.
- Wu N (1999) The development process of Tibetan pastoral society in the last four decades and its impacts on pastoral mobility in northwestern Sichuan, China. In: *Spatial Mobility and Assurance of Existence* (ed. Janzen J), pp. 153–166. Dietrich Reimer Verlag, Berlin.
- Wu N, Liu Z (1998) Probing into causes of geographical pattern of subalpine vegetation on the eastern Qinghai-Tibetan Plateau. *Chinese Journal of Apllied Environment* and Biology, 4, 290–297, in Chinese with an English abstract.
- Wu N, Yan Z (2002) Climate variability and social vuneralability on the Tibetan Plateau: dilemma on the road of pastoral reform. *Erdkunde*, 56, 2–14.
- Wu Q, Zhang T (2008) Recent permafrost warming on the Qinghai-Tibetan Plateau. Journal of Geophysical Research, 113, D13108.
- Wu F, Bao W, Li F, Wu N (2008) Effects of drought stress and N supply on the growth, biomass partitioning and water-use efficiency of Sophora davidii seedlings. Environmental and Experimental Botany, 63, 248–255.
- Wu Q, Zhang T, Liu Y (2010) Permafrost temperatures and thickness on the Qinghai-Tibet Plateau. Global and Planetary Change, 72, 32–38.
- Wu XD, Zhao L, Wu TH et al. (2013) Observation of CO<sub>2</sub> degassing in Tianshuihai Lake Basin of the Qinghai-Tibetan Plateau. Environmental Earth Sciences, 68, 865–870.
- Xiang S, Guo R, Wu N, Sun S (2009) Current status and future prospects of Zoige Marsh in Eastern Qinghai-Tibet Plateau. *Ecological Engineering*, **35**, 553–562.
- Xu X, Ouyang H, Cao G, Pei Z, Zhou C (2004) Nitrogen deposition and carbon sequestration in alpine meadows. *Biogeochemistry*, **71**, 353–369.
- Xu ZX, Gong TL, Li JY (2008) Decadal trend of climate in the Tibetan Plateau—regional temperature and precipitation. *Hydrological Processes*, 22, 3056–3065.
- Xu B, Cao J, Hansen J *et al.* (2009) Black soot and the survival of Tibetan glaciers. *Proceedings of the National Academy of Sciences*, **106**, 22114–22118.
- Xu Z, Wan C, Xiong P, Tang Z, Hu R, Cao G, Liu Q (2010) Initial responses of soil CO<sub>2</sub> efflux and C, N pools to experimental warming in two contrasting forest ecosystems, Eastern Tibetan Plateau, China. *Plant and Soil*, **336**, 183–195.
- Yan Z, Wu N (2005) Rangeland privatization and its impacts on the Zoige wetlands on the Eastern Tibetan Plateau. Journal of Mountain Science, 2, 105–115.
- Yang M (2004) Desertification and its relationship with permafrost degradation in Qinghai-Xizang (Tibet) Plateau. Cold Regions Science and Technology, 39, 47–53.
- Yang Y, Fang J, Tang Y, Ji C, Zheng C, He J, Zhu B (2008) Storage, patterns and controls of soil organic carbon in the Tibetan grasslands. *Global Change Biology*, 14, 1592–1599.
- Yang Y, Fang J, Smith P et al. (2009) Changes in topsoil carbon stock in the Tibetan grasslands between the 1980s and 2004. Global Change Biology, 15, 2723–2729.
- Yang M, Nelson FE, Shiklomanov NI, Guo D, Wan G (2010a) Permafrost degradation and its environmental effects on the Tibetan Plateau: a review of recent research. *Earth-Science Reviews*, **103**, 31–44.
- Yang Y, Fang J, Ji C, Ma W, Su S, Tang Z (2010b) Soil inorganic carbon stock in the Tibetan alpine grasslands. *Global Biogeochemical Cycles*, 24, GB4022.
- Yang Y, Fang JY, Fay PA, Bell JE, Ji CJ (2010c) Rain use efficiency across a precipitation gradient on the Tibetan Plateau. *Geophysical Research Letters*, 37, L15702.
- Yang H, Xie P, Ni L, Flower RJ (2011) Underestimation of CH<sub>4</sub> Emission from Freshwater Lakes in China. Environmental Science & Technology, 45, 4203–4204.
- Yao T, Shi Y, Thompson LG (1997) High resolution record of paleoclimate since the Little Ice Age from the Tibetan ice cores. *Quaternary International*, 37, 19–23.
- Yao T, Liu X, Wang N, Shi Y (2000) Amplitude of climatic changes in Qinghai-Tibetan Plateau. *Chinese Science Bulletin*, **45**, 1236–1243.
- Yao T, Pu J, Lu A, Wang Y, Yu W (2007) Recent glacial retreat and its impact on hydrological processes on the Tibetan Plateau, China, and surrounding regions. *Arctic, Antarctic, and Alpine Research*, 39, 642–650.

- Yu H, Luedeling E, Xu J (2010) Winter and spring warming result in delayed spring phenology on the Tibetan Plateau. Proceedings of the National Academy of Sciences, 107, 22151–22156.
- Zhang YL, Zhang W, Li SC, Zheng D (2005) An analysis about Statistic data on the Tibetan Plateau: a case study on population. *Progress In Geography*, **24**, 11–19, in Chinese with an English abstract.
- Zhang G, Tian J, Jiang N, Guo X, Wang Y, Dong X (2008) Methanogen community in Zoige wetland of Tibetan Plateau and phenotypic characterization of a dominant uncultured methanogen cluster ZC-I. Environmental Microbiology, 10, 1850–1860.
- Zhang G, Xie H, Kang S, Yi D, Ackley SF (2011a) Monitoring lake level changes on the Tibetan Plateau using ICESat altimetry data (2003–2009). *Remote Sensing of Environment*, **115**, 1733–1742.
- Zhang Y, Wang GX, Wang YB (2011b) Changes in alpine wetland ecosystems of the Qinghai-Tibetan Plateau from 1967 to 2004. Environmental Monitoring and Assessment, 180, 189–199.
- Zhang SH, Chen DD, Sun DS, Wang XT, Smith JL, Du GZ (2012) Impacts of altitude and position on the rates of soil nitrogen mineralization and nitrification in alpine meadows on the eastern Qinghai-Tibetan Plateau, China. *Biology and Fertility of Soils*, 48, 393–400.
- Zhang G, Zhang Y, Dong J, Xiao X (2013) Green-up dates in the Tibetan Plateau have continuously advanced from 1982 to 2011. Proceedings of the National Academy of Sciences of the United States of America, 110, 4309–4314.
- Zhao C, Liu Q (2008) Growth and physiological responses of Picea asperata seedlings to elevated temperature and to nitrogen fertilization. *Acta Physiologiae Plantarum*, **31**, 163–173.
- Zhao C, Liu Q (2009) Growth and photosynthetic responses of two coniferous species to experimental warming and nitrogen fertilization. *Canadian Journal of Forest Research*, 39, 1–11.
- Zhao L, Li Y, Zhao X *et al.* (2005) Comparative study of the net exchange of  $CO_2$  in 3 types of vegetation ecosystems on the Qinghai-Tibetan Plateau. *Chinese Science Bulletin*, **50**, 1767–1774.
- Zhao L, Li Y, Xu S, Zhou H, Gu S, Yu G, Zhao X (2006) Diurnal, seasonal and annual variation in net ecosystem CO<sub>2</sub> exchange of an alpine shrubland on Qinghai-Tibetan Plateau. *Global Change Biology*, **12**, 1940–1953.
- Zheng Y, Yang W, Sun X, Wang SP, Rui YC, Luo CY, Guo LD (2012) Methanotrophic community structure and activity under warming and grazing of alpine meadow on the Tibetan Plateau. *Applied Microbiology and Biotechnology*, 93, 2193–2203.
- Zhu D, Chen H, Zhu QA, Wu Y, Wu N (2012) High carbon dioxide evasion from an Alpine Peatland Lake: the central role of terrestrial dissolved organic carbon input. Water, Air, & Soil Pollution, 223, 2563–2569.
- Zhuang Q, He J, Lu Y, Ji L, Xiao J, Luo T (2010) Carbon dynamics of terrestrial ecosystems on the Tibetan Plateau during the 20th century: an analysis with a processbased biogeochemical model. *Global Ecology and Biogeography*, **19**, 649–662.
- Zimov SA, Voropaev YV, Semiletov IP et al. (1997) North Siberian Lakes: a methane source fueled by pleistocene carbon. Science, 277, 800–802.

# Supporting Information

Additional Supporting Information may be found in the online version of this article:

Appendix S1. Integrated biosphere simulator model and its use to simulate trends for the Qinghai-Tibetan Plateau.Fig. S1. Integrated biosphere simulator simulated net primary production plotted against MODIS NPP product on QTP.